SUB-BOTTOM PROFILING PROVIDES CRITICAL INFORMATION FOR UNDERSTANDING MUNITIONS BURIAL

35th SAGEEP Annual Meeting, New Orleans, LA; Session: MR Underwater Session I Coauthors: Mehrez Elwaseif ¹, Brett Doerr ¹, and Kevin Cloe ² Jacobs (1); NAVFAC Atlantic (2)

April 5, 2023

Outline

- Study Objective Why is understanding sand thickness important at an underwater munitions site?
- Methodology Sub-Bottom Profiler (SBP) Systems
 - Advantages and important considerations
 - Selected SBP system
- Sediment Thickness Survey Study Area Vieques, PR
- Results
- Conclusions

Why is Understanding Sand Thickness Important?



- Burial is a significant factor in underwater munitions mobility
 - Munitions remain on top of hard bottom, partially bury in seagrass, and partially to fully bury in sand
 - In general, munitions tend to self-bury over time versus moving laterally in sandy, relatively shallowwater conditions
 - This is where beachgoers want to be!
 - Once buried, munitions tend to stay buried and may continue to bury deeper depending on water depth, sand and hard-bottom depth, wave/current conditions, sand grain size, and beach dynamics

Sub-Bottom Profiler (SBP) Systems



(A) Non-Parametric SBPs

Advantages

- High penetration depth (up to hundreds of feet)
- High vertical resolution
- Ability to operate at range of frequencies at one time (higher resolution seabed images)

Important Considerations

- Recommended fixed height is 15 24 ft above seafloor
- Low lateral resolution/wide footprint
- Potential impact on marine mammals
- Weight (impacts size of vessel necessary)

(B) Parametric SBPs

Advantages

- High lateral resolution/small footprint
- Lightweight (can be mounted to smaller vessels)
- Can operate in as little as 2 ft of water
- Lower potential impact on marine mammals

Important Considerations

- Up to three user-selected frequencies (reduced vertical resolution relative to nonparametric SBPs)
- Lower vertical penetration depth and resolution



Selected SBP System Configuration

System Selected

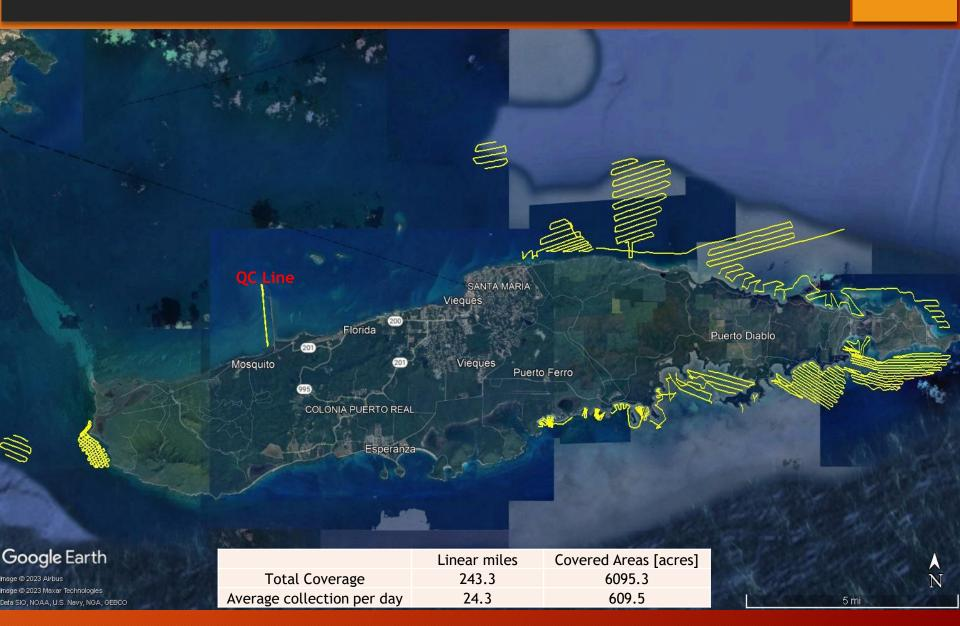
- Innomar SES2000 parametric SBP system
 - Connected to Trimble R2 GPS unit with cm-level positioning accuracy
 - Mounted to 37' Zodiac vessel

<u>Setup</u>

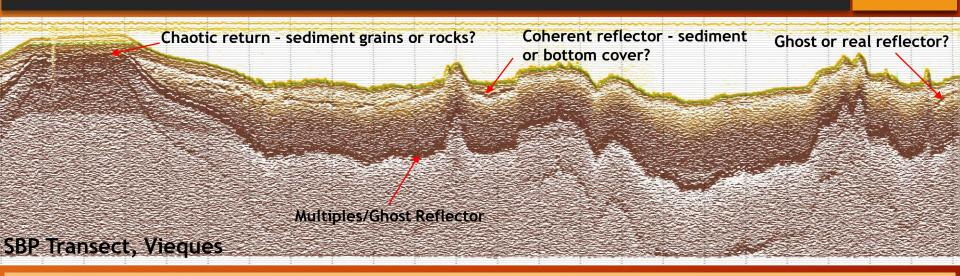
- Customized mounting bracket
- Initial QC tests to minimize impact on system data due to vessel engine and rough sea conditions
- Additional QC tests prior to collecting production data to identify optimum SBP pulse settings and vessel speed.



Study Area - Vieques Sediment Thickness Survey



Interpretation Challenges



- Chaotic return/random reflection events caused by real features such as very loose sand, irregular rock surfaces, highly variable bottom cover, etc.
- Coherent reflector/laterally continuous reflection events caused by density contrast among laterally "homogeneous" media
- Multiples/ghost reflector it mimics seabed configuration and is caused by reflection of acoustic signal between water surface and seabed; inherent to any seismic technology
- Ghost/real reflector either a ghost (as described above) or a real feature
- In general, these interpretation challenges are resolved using other lines of evidence such as:
 - ground truthing
 - maps from other studies
 - boring (if possible)

Seafloor Bottom Types in Survey Area



Inage © 2023 Maxar Technologies Inage © 2023 Airbus

5 mi

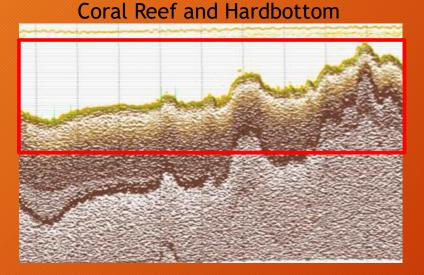
Survey Ground Truthing



Scientific divers performing ground truthing of sub-bottom profiler results

Sub-bottom Profiles and Ground Truthing

Selected Ground Truthing Results



Sand and scattered rocks



Sand



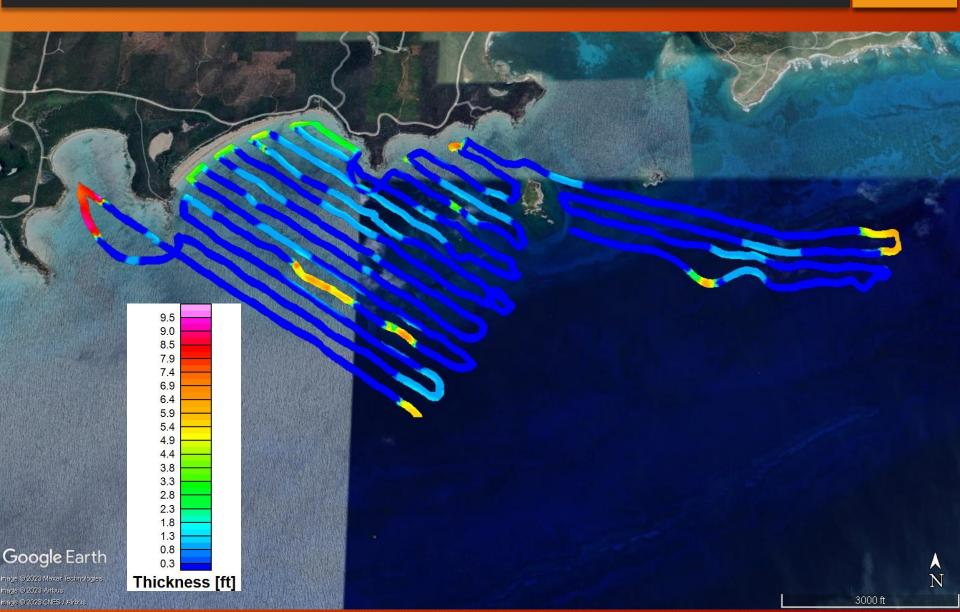
Dense Seagrass

Ground truthing helps confirm/refine SBP signature interpretation regarding different covers, sub-bottom structures, and thicknesses



Preliminary Sediment Thickness Results

J



Conclusions/Use

 Effective tool for helping to determine where and how deep munitions may bury

 Will use data to generate a sediment thickness contour map of the offshore munitions site

- Survey results will be used, together with information gathered regarding munitions types and mobility, to enhance remedy decisions
- * To improve data collection, quality, and interpretation:
 - * Select the type of system based on site-specific conditions and needs
 - Perform setup and initial testing to optimize system/vessel settings and minimize data interference
 - Calibrate SBP data against other lines of evidence to ensure accurate interpretation of bottom and sub-bottom structures



Questions?