A Chronology of RCAs with New AGC Technology in Challenging Environments

April 4, 2023

















Brief Croft Overview

Project Objective

MMRP Remedial Action

Area/Location

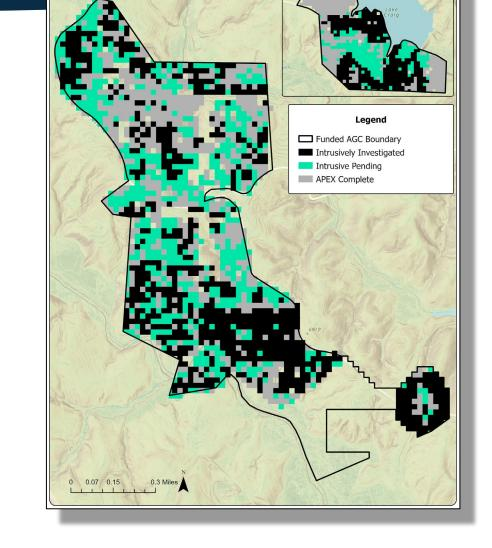
→ 609 Funded Acres, Croft State Park - Spartanburg, SC

Site Conditions

→ Dense mature forest, dense understory, diverse terrain (ravines, ridges)

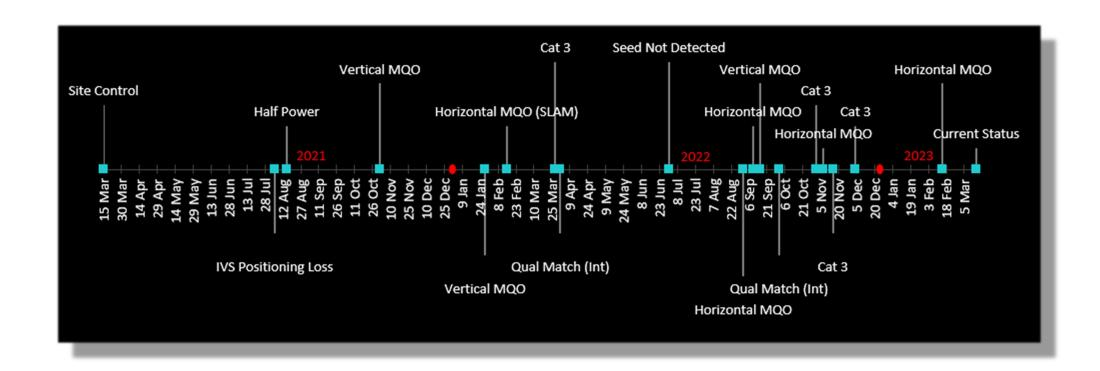
Technology

- → Preference to use Dynamic APEX (White River Technologies)
- → Simultaneous Location and Mapping (SLAM) Data positioning
- → Robotic Total Station (RTS) Intrusive operations





Timeline





RCA Timeline March 2021

Geodetic Control

- → PLS RTS surveyed grid corners
- → Multiple root causes
 - → PLS conducted prior to veg removal
 - Veg removal equipment/personnel moving nails
 - → Lack of QC reporting by PLS
- → CA: Conduct PLS after veg removal, reestablish control, provide daily PLS QC reporting.

Before



After

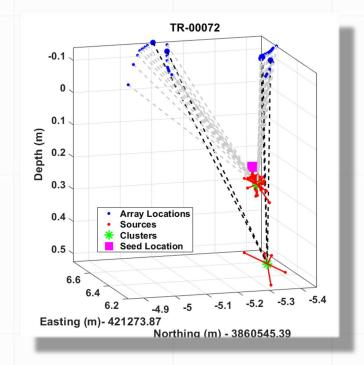




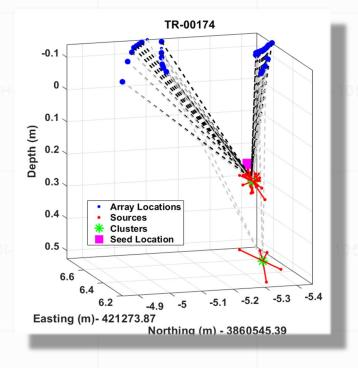
RCA Timeline Nov 2021

Vertical MQO > 15 cm

- → Two clusters close in X/Y space, but depths are different.
- Minor difference in cluster Confidence by 0.01 resulted in picking the wrong cluster as TOI
- → CA: Use 3D distance (X/Y/Z) for Clusters when Confidence above threshold. Same X/Y but different Z.



- → Deep cluster chosen as TOI based on 0.94 Confidence.
- → Vertical offset of 21.2 cm to QC seed



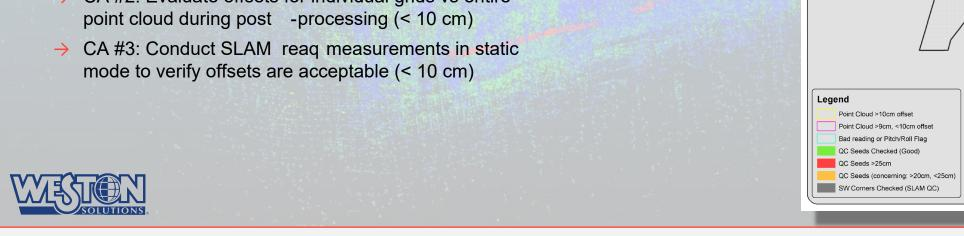
- Shallower cluster chosen as Cat 3 based on 0.93 Confidence.
- → Vertical offset of 6 cm to QC seed

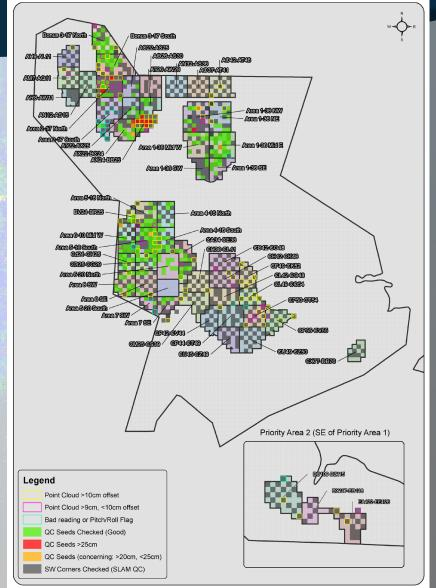


RCA Timeline Feb 2022

Horizontal MQO > 25 cm

- 9 QC seed failures in close proximity
- Due to inaccurate point clouds (SLAM)
 - → New tech learning QC procedures, not enough PLS control points used
 - → Sparked site -wide assessment. 33 grids ID'd.
- → CA #1: Establish collection method using more control points (every PLS corner)
- → CA #2: Evaluate offsets for individual grids vs entire point cloud during post -processing (< 10 cm)





April/May 2022

Qualitative Match (Intrusive)

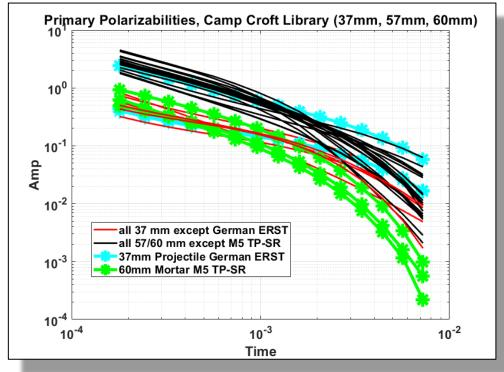
- → Polarizability signatures at TG 3 very similar across 37mm-60mm
- → Due to amplitude
- → CA: Tailor acceptable size-bands for one-pass classification
 - \rightarrow 37-8 lm m, >8 lm m



CK49-22, TOI, **60mm Mortar** , 24.6 cm



CO 50 - 49, TO I, **57mm Projectile**, 10.8 cm





CC27-27, TOI, **37mm Projectile**, 6.8 cm

Jul 2022

Seed Not Detected

- → QC seed not detected at all
- → Wildlife removing seeds becoming more common
- → CA: None. However, UXOQCS using cayenne pepper during seeding.

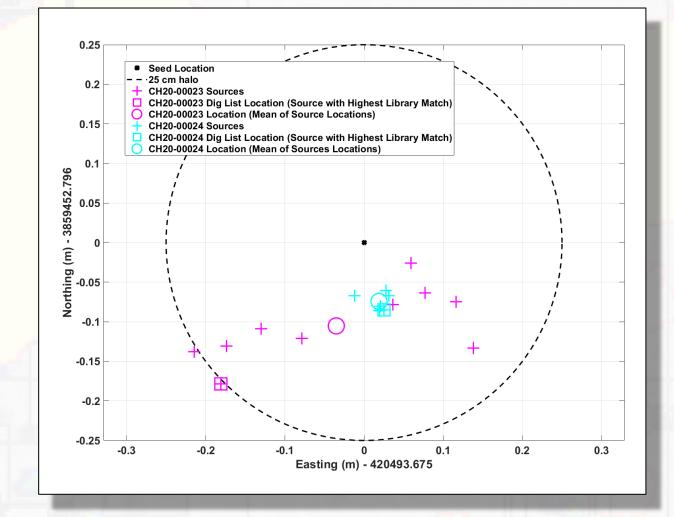




Sep 2022

Horizontal MQO >25 cm

- → Best source based on stats chosen as TOI.
 - → Two groups of sources in example
- → CA: Implement mean of sources to represent cluster

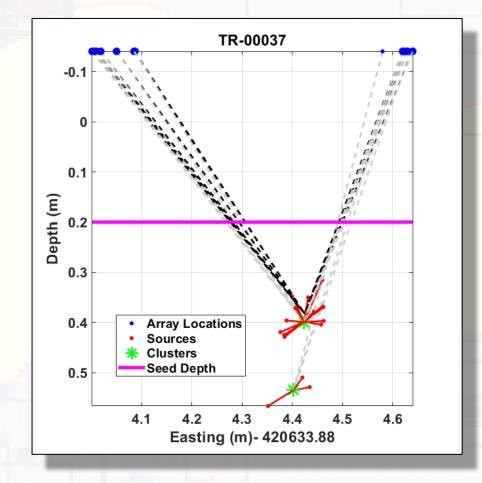




Sep 2022

Vertical MQO >15 cm

- → Sensor stand off distance was elevated
 - → Terrain
- → CA: Select multiple clusters when 'best' cluster is not obvious



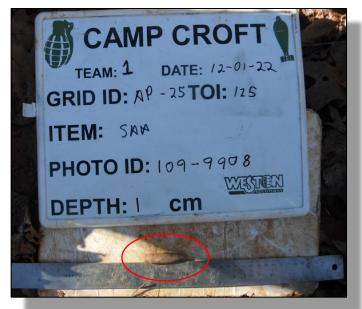
- → Ground truth of seed was 20 cm.
- → Prediction was 40 cm




Oct 2022

Qualitative Match (Intrusive)

- → SAA being recovered from larger predictions
- → CA # 1: Add explanations to dig results to better explain qualitative mismatch (single item recoveries only)
 - → Magnetic soil, below threshold, low amp
- → CA # 2: UXOQCS to conduct in-field QC checks when predictions are 8 lmm or larger.
- → SAA 883 targets



AP25-125, TOI, Hand Grenade, 1 cm



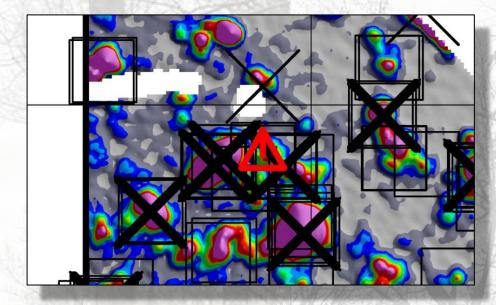
AR10-48, TOI, **57mm Projectile**, 44.3 cm



Nov 2022

Cat 3 QC seed

- → Originally thoughts we seeded in cluttered area (not following SOP)
- → Root Cause: Power line interference
- → CA: Developed coherent noise filter



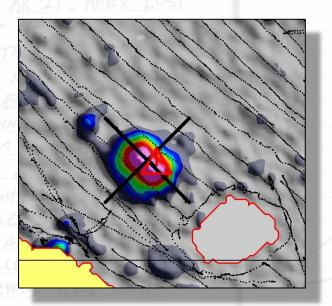
ID	Category	Confidence	AutomatedUXOType	UTM_E_m_	UTM_N_m_	Depth_m_	ModelFit
TR-00134	3	0.84928	37mm Projectile	422148.51	3858938.44	0.173	0.886
TR-00134	1	0.8911	Small ISO80	422148.51	3858938.43	0.139	0.97079

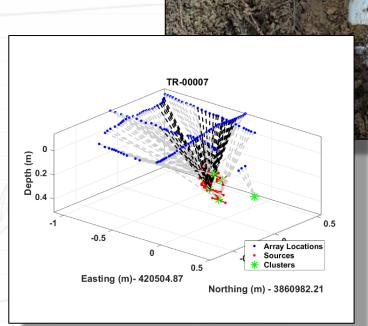


Feb 2023

Horizontal MQO >25 cm

- → QA seed
- → Compromised positional data kept (inexperienced collection team)
- → Led to positional SLAM discussion after recollected data



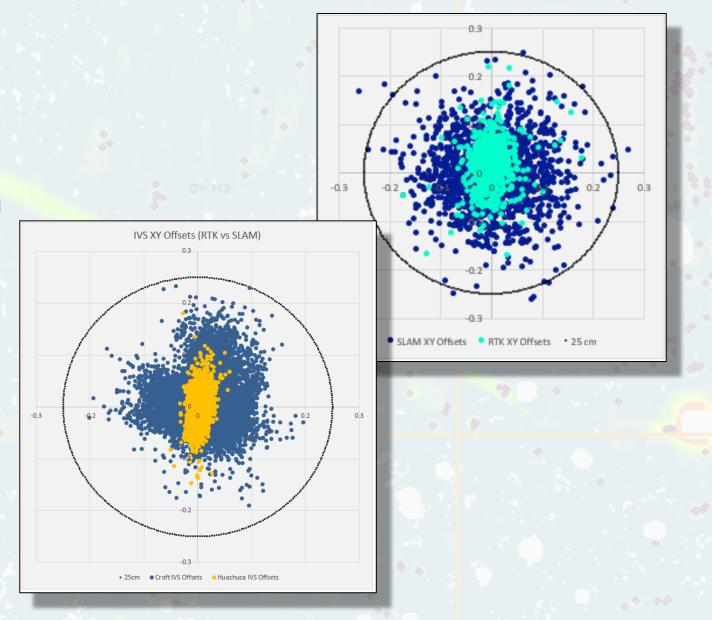




Current Situation

Horizontal MQO >25 cm

- → Small stack of QC seed failures classified as TOI but just outside 25 cm
- Aiming to adjust MQO based on SLAM positioning
- → TBD





Project Team Acknowledgements

U.S. Army Engineering and Support Center, Huntsville

USACE EM CX

USACE Savannah District

USACE Wilmington District

White River Technologies

KAARTA

SCPRT



Questions?



